Applying environmental flow in hydropower rivers of Finland

Seppo Hellsten



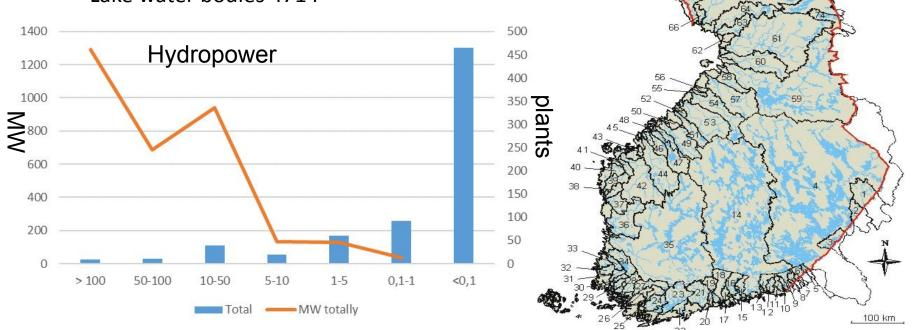


Europe-INBO 2022

September 26th 2022 - September 29th 2022 - Annecy, France

Finland – the land of waters:

- Landarea 338 424 km²
- 187 888 lakes (>0.05 ha)
 - Lake water bodies 4714

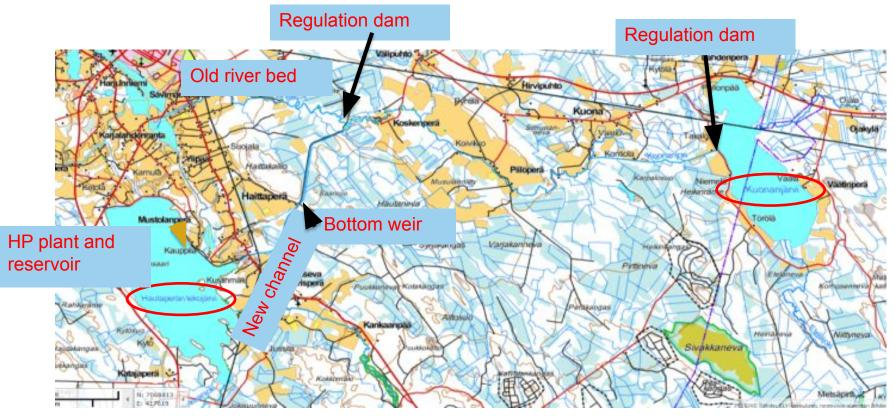


Current situation in hydropower rivers of Finland

- The majority of the minimum flows is discharging from the power plant to the main river channel.
 - Most of the minimum flows are constant throughout the year (45 %) or are varying due to season (25 %).
- 53 power plants have had zero flows during the last three years.
 - Majority zero flows weekly or monthly with an average length of less than 24 hours.
 - Main reason for zero flows is the normal operation of the plant.
- At least 7 power plants have sloping (more than one meter difference to next dam) on river stretch
 - Completely dry river stretch
- Need to apply environmental flow



Heavily modified small rivers with dry stretches - River Kuonanjoki



Old natural river stretch

- Iength 6,8 km
 - Elevation difference 37 m
- Since 1970 until 2006 only some temporary discharges
 - Since 2006 1.6.-31.8. 100 l/s
- Rapids restored 2005-2006 after timber floating
- Natural grayling population, trout disappeared

NEED FOR ENVIRONMENTAL FLOW



115 l/s

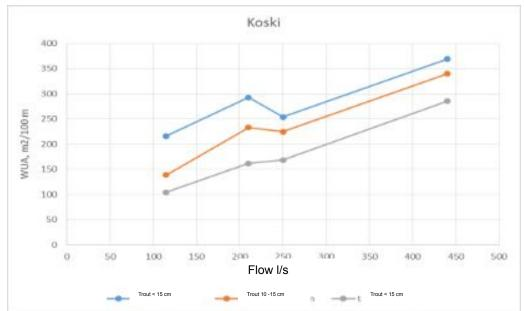


440 l/s



250 I/s





Final environmental flow plan 2017

Discharges to old river bed

- Winter (16.11.) 200 l/s.
- Spring at least 8 days more 5 m³/s.
- After spring flood 350 l/s.

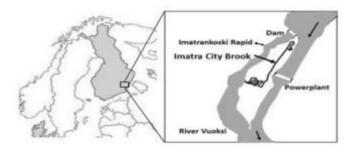
Costs

- Total hydropower loss 204 000 €, new regulation dam 35 000 €
- Agreement: Vattenfall Itd. 47,3 %, Haapajärvi city 14,6 %, Local environmental centre 38,1 %

Artificial small rivers and brooks with limited flow Imatra city brook 2015, River Vuoksi

- Constructed channel with 300 /150 litres/sec (summer/winter)
- Touristic landscape (aspect of environmental flow)
- New spawning habitat for the brown trout of the main river
- Flow and habitat modeling were used in the planning to optimize

habitat area and quality for trout inveniles



Imatrankoski HPP is the largest facility in Finland

> Built 1922-1929 Head 24 m 192 MW 1 000 GWh



Monitoring 2016-2022 KAS ely-centre, SYKE

- 10 species of natural fish
- High density of brown trout
- First summer juveniles 40 / 100 m2
- High survival rate, 75 % of
 - first second summer juveniles
- Production 5 times greater/area than in natural rivers
- Monitoring of benthic macroinvertebrates:
- Enough feeding habitats, fish in good condition
- Indices of macroinvertebrates: the brook is in good ecological state in 2-3 years
- Succeeded compensative habitat





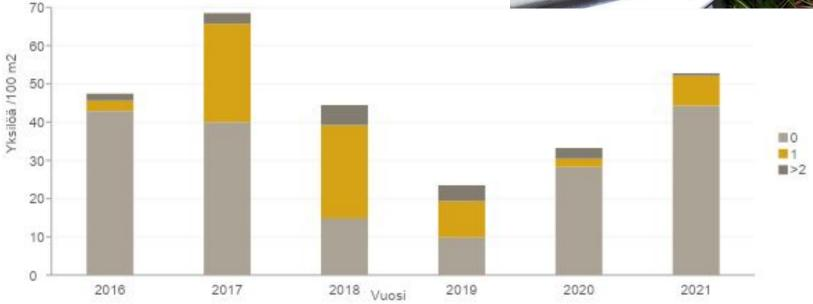
Average brown trout density (individuals per 100m²) age groups 0, 1 and over

2 yrs in 2016-2021.

New electrofishing results from September 2022; will be the best year for

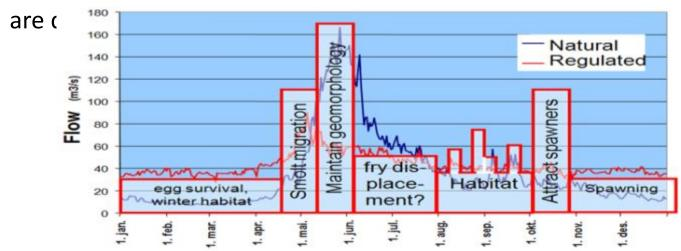
brown trout juvenile density. Some sites over 250 individuals per 100m²





How to define e-flow


- Hydrological methods (Tennant) suitable only to evaluate large variations (near natural flow)
- Hydraulic methods (Wetted perimeter) fits to U-shaped rivers better than V-shaped
- Habitat modelling gives best results but is relatively expensive
- Building block methodology (holistic) most suitable, but results



11


Conclusion to develop e-flow

- Regulation practices should be developed to match the annual operation schedule of hydropower and the natural migration cycles of fish
- More flexibility in water permits (flexible compensation etc)
- Focus on most valuable sites and prioritization using cost-benefit analysis that incorporates ecological and societal benefits
- Co-operation with different stakeholders using expert workshops and data-analysis
- Water act should be changed
 - to allow change old regulation permits
 - possibilities to compensate harmful impacts also in other water courses instead of hydropower river



And finally

- Environmental or ecological or GEP-flow should be applied as part of programme of measures in river basin planning
- Building block methodology is simple way to start
- Eutrophication must be reduced at first stage to get good status of waters



Thank you!



